

# **Approval**

# Carmichael Coal Mine and Rail Infrastructure Project, Queensland (EPBC 2010/5736)

This decision is made under sections 130(1) and 133 of the *Environment Protection and Biodiversity Conservation Act 1999*.

# **Proposed action**

person to whom the approval is granted	Adani Mining Pty Ltd				
proponent's ACN (if applicable)	27 145 455 205	neithbar Sait			
proposed action	To develop an open cut and underground coal mine, 189 km rail link and associated infrastructure approximately 160 km north west of Clermont in central Queensland [See EPBC Act referral 2010/5736].				

# **Approval decision**

Controlling Provision	Decision	
World Heritage properties (sections 12 & 15A)	Approved	
National Heritage places (sections 15B & 15C)	Approved	
Wetlands of international importance (sections 16 & 17B)	Approved	
Listed threatened species and communities (sections 18 & 18A)	Approved	
Listed migratory species (sections 20 & 20A)	Approved	
Great Barrier Reef Marine Park (sections 24B & 24C)	Approved	
A water resource, in relation to coal seam gas development and large coal mining development (sections 24D & 24E)	Approved	

## conditions of approval

This approval is subject to the conditions specified below.

# expiry date of approval

This approval has effect until 30 June 2090.

#### **Decision-maker**

name and position

The Hon Greg Hunt MP

Minister for the Environment

signature

date of decision

July 2014

### Conditions attached to the approval

 The Minister may determine that a plan, strategy or program approved by the Queensland Government satisfies a plan, strategy or program required under these conditions.

# **Project area**

 For the purpose of the action, the approval holder must not clear vegetation outside the Project Area shown at <u>Appendix A</u> unless targeted surveys have demonstrated that Matters of National Environmental Significance are unlikely to be impacted.

# Groundwater management and monitoring plan

- 3. At least three months prior to **commencing excavation of the first box cut**, the **approval holder** must submit to **the Minister** for approval a Groundwater Management and Monitoring Plan (GMMP). The GMMP must contain the following:
  - a) details of a groundwater monitoring network that includes:
    - (i) control monitoring sites
    - (ii) sufficient bores to monitor potential impacts on the Great Artesian Basin(GAB) aquifers (whether inside or outside the Project Area)
    - (iii) a rationale for the design of the monitoring network with respect to the nature of potential **impacts** and the location and occurrence of **Matters of National Environmental Significance** (whether inside or outside the **Project Area**).
  - b) baseline monitoring data
  - c) details of proposed trigger values for detecting impacts on groundwater levels and a description of how and when they will be finalised and subsequently reviewed in accordance with state approvals
  - details of the timeframe for a regular review of the GMMP in accordance with the requirements of the environmental authority issued under the *Environmental Protection Act 1994* (Qld), and subsequent updates of the GMMP, including how each of the outcomes of the following will be incorporated:

- (i) independent review and update of the **groundwater conceptual model**, as well as the **numerical groundwater model** and water balance calculations (if recommended by the independent auditor), to incorporate monitoring data
- (ii) future baseline research required by the Queensland Coordinator-General into the **Mellaluka Springs Complex** (Appendix 1, Section 3, Condition 1 of the **Coordinator-General's Assessment Report**)
- (iii) the GAB Springs Research Plan (Conditions 25 and 26)
- (iv) the Rewan Formation Connectivity Research Plan (Conditions 27 and 28).
- e) provisions to make monitoring data available to **the Department** and Queensland Government authorities (if requested) on a six monthly basis for inclusion in any cumulative impact assessment, regional water balance model, bioregional assessment or relevant research required by the **Bioregional Assessment of the Galilee Basin sub-region and the Lake Eyre Basin and any subsequent iterations**
- f) provisions to make monitoring results publicly available on the **approval holder**'s website for the life of the project
- g) a peer review by a **suitably qualified independent expert** approved by **the Minister** in writing, and a table of changes made in response to the peer review.
- The approval holder must not commence excavation of the first box cut until the GMMP has been approved by the Minister in writing. The approved GMMP must be implemented.

**Note:** Many elements of the GMMP are also required under the state approval for the project. Where possible, a combined document should be prepared that addresses both state government and EPBC Act approval conditions.

#### Matters of National Environmental Significance management plan/s

5. At least three months prior to **commencement** of **mining operations**, the **approval holder** must submit to **the Minister** for approval **Matters of National Environmental Significance** plan/s for the management of direct and indirect **impacts** of **mining operations** on (MNESMP).

**Note:** If the MNESMP does not address any specific future activities (eg possible additional seismic surveys or specific mining stages) it should be updated in accordance with Condition 33.

- 6. The MNESMP must be consistent with relevant recovery plans, threat abatement plans and approved conservation advices and must include:
  - a) a description of environmental values for each of the Matters of National Environmental Significance addressed in the plan
  - b) details of baseline and **impact** monitoring measures to be implemented for each of the **Matters of National Environmental Significance** including control and **impact** sites to be monitored throughout the life of the project. The monitoring must provide sufficient data to quantify likely **impacts** resulting from **mining operations**, including **subsidence** and changes in groundwater levels, to set habitat management goals (Conditions 6e) and 6f))

- c) details of potential impacts, including area of impact, on each of the Matters of National Environmental Significance from mining operations, including impacts from:
  - (i) vegetation clearing
  - (ii) **subsidence** from underground mining, including **subsidence** induced fracturing and any changes to groundwater or surface water flow
  - (iii) mine dewatering
  - (iv) earthworks
  - (v) noise and vibration
  - (vi) emissions (including dust)
  - (vii) light spill and other visual impacts
  - (viii) stream diversion and flood levees
  - (ix) weeds and pests.
- d) measures that will be undertaken to mitigate and manage impacts on Matters of National Environmental Significance resulting from mining operations. These measures must include but not be limited to:
  - (i) the use of fauna spotters prior to and during all vegetation clearing activities to ensure **impacts** on **Matters of National Environmental Significance** are minimised
  - (ii) measures to avoid **impacts** on **Matters of National Environmental Significance** and their habitat located in the **Project Area**, but outside areas to be cleared, constructed upon and / or undermined, including adjacent to cleared areas
  - (iii) measures to rehabilitate all areas of **Matters of National Environmental Significance** habitat
  - (iv) habitat management measures including but not limited to management of **subsidence** and groundwater **impacts** of the project.
- e) goals for habitat management for each relevant **Matters of National Environmental Significance**
- a table of specific criteria for assessing the success of management measures against goals, and triggers for implementing corrective measures if criteria are not met within specified timeframes. This table must include but not be limited to measures relating to **subsidence** and groundwater **impacts**, including early warning triggers for **impacts** on groundwater at the **Doongmabulla Springs**Complex and the Carmichael River. Goals and triggers must be based on the baseline condition of the relevant Matters of National Environmental Significance as determined through baseline monitoring (see Conditions 3b) and 6b)). Corrective measures must include provision of offsets where it is determined that corrective management measures have not achieved goals within specified timeframes (see Conditions 11m) and 11o))

- g) an ongoing monitoring program to determine the success of mitigation and management measures against the stated criteria in Condition 6f), including monitoring locations, parameters and timing. Monitoring for water resource **Matters** of National Environmental Significance must include hydrogeological, hydrological and ecological parameters
- h) details of how compliance will be reported
- i) details of how the MNESMP will be updated to incorporate and address outcomes from research undertaken for **Matters of National Environmental Significance** under this and any **state approvals**, including updating of goals, criteria and triggers (as required under Conditions 6e) and 6f))
- j) details of qualifications and experience of persons responsible for undertaking monitoring, review, and implementation of the MNESMP
- k) In the event that the future baseline research required by the Queensland Coordinator-General (Appendix 1, Section 3, Condition 1 of the Coordinator-General's Assessment Report) identifies that the Mellaluka Springs Complex provides high value habitat for the black throated finch, the approval holder must include management measures to address impacts resulting from drawdown at the Mellaluka Springs Complex in the MNESMP
- details of how, where habitat for an EPBC Act listed threatened species or community not previously identified and reported to the Department is found in the Project Area, the approval holder will notify the Department in writing within five business days of finding this habitat, and within 20 business days of finding this habitat will outline in writing how the conditions of this approval will still be met (refer Condition 11j)).
- 7. **Mining operations** must not **commence** until the required MNESMP have been approved by **the Minister** in writing. The approved plan/s must be implemented.

**Note:** Management plans (such as the Black Throated Finch Management Plan and the Groundwater Dependent Ecosystems Management Plan) may also be required under **state approvals**. Whenever possible a combined document should be prepared to address both state government and EPBC Act approval conditions.

**Note: Impacts** of the action other than **mining operations** will be offset as required in accordance with Conditions 8 to 11, but will be otherwise managed in accordance with **state approvals** – this is of particular relevance when **impacts** may occur prior to approval of the MNESMP.

### Offset requirements

8. The **approval holder** must **legally secure** the minimum offset areas detailed in Table 1 within two years of **commencement** of the **specified component** of the action.

**Table 1.** Minimum offset areas required for **impacts** on **EPBC Act listed threatened species and communities** and initial contribution to offsets for **subsidence impacts** from underground mining.

Environmental value	Offset for mining operations north of Carmichael River (hectares)	Offset for mining operations south of Carmichael River (hectares)	Initial offset for underground mining component (hectares)	Offset for off- lease infrastructure (hectares)	Offset for rail east component (hectares)	Offset for rail west component (hectares)
Black throated finch (southern)	18 204.06	10 739.39	2,000.00	7.62	2.44	46.48
Brigalow ecological community	15.12	721.11		0.00	6.26	72.50
Ornamental snake*	96.39	38.61		0.00	0.00	0.00
Squatter pigeon (southern)*	1598.00	902.00		0.00	0.00	0.00
Waxy cabbage palm	90.00	0.00		0.00	0.00	0.00
Yakka skink*	3770.48	1815.42		1.87	0.60	11.63

**Note:** Offsets for different species may overlap where they share the same habitat requirements.

## **Biodiversity Offset Strategy and biodiversity funding**

- To compensate for authorised unavoidable impacts on Matters of National Environmental Significance, the approval holder must submit a Biodiversity Offset Strategy (BOS) to the Minister for approval at least three months prior to commencement of mining operations.
- Offsets for authorised unavoidable impacts (defined in Table 1), and water resource impacts must be managed in accordance with the BOS.

### General requirements

- 11. The BOS must be consistent with the **Galilee Basin Strategic Offset Strategy**, relevant recovery plans, threat abatement plans, conservation advices and MNESMP (see Condition 6), including the Black Throated Finch Management Plan (Appendix 1, Section 1, Schedule I, condition I6 of the **Coordinator-General's Assessment Report**) and must include:
  - a) location of species and communities habitat offset areas including maps in electronic Geographic Information System (GIS) format
  - b) implementation of an annual GAB offset measure, of returning at least 730 megalitres per annum for a minimum five year period from **commencement** of **excavation of the first box cut**, to offset the predicted annual **water take** associated with the action. This offset measure is to achieve a measurable outcome in accordance with one or more of the following principles:
    - (i) reduce current extraction rates from the GAB to increase hydraulic pressure

- (ii) increase pressure in the GAB
- (iii) protect and rehabilitate the GAB springs
- (iv) other measures consistent with government policies and strategies to protect and manage the GAB.
- c) the offset measure described in Condition 11b) is to be developed and delivered in consultation with the Queensland Government department administering the authorisation of the water take
- d) details of how offset sites have been or will be **legally secured** within required timeframes to ensure their long-term protection
- e) a monitoring program for the offset site/s suitable to measure the success of the management measures against stated performance criteria including monitoring locations, parameters and timing
- f) a description of the potential risks to the successful implementation of the BOS, and details of contingency measures that will be implemented to mitigate these risks
- g) details of how the BOS will be updated to incorporate outcomes from research undertaken for Matters of National Environmental Significance under this and any state approvals, including updating of goals, criteria and triggers (as outlined at Conditions 6e) and 6f)). This must include outcomes of baseline research required by the Queensland Coordinator-General to identify whether the Mellaluka Springs Complex provides high value habitat for the black throated finch (Appendix 1, Section 3, Condition 1 of the Coordinator-General's Assessment Report)
- h) an outline of how compliance will be reported
- i) details of persons responsible for undertaking monitoring, review, and implementation of the BOS
- j) detailed processes for any residual impacts on Matters of National Environmental Significance, (see Condition 6f)) to be offset in accordance with the EPBC Act Offsets Policy including a process for offset requirement to be developed in consultation with the Department and relevant Queensland Government agencies
- a detailed process for any significant residual impact on any EPBC listed threatened species or ecological community not identified in Table 1 to be offset in accordance with the EPBC Act Offsets Policy (refer Condition 6l))
- in the event that the future baseline research required by the Queensland Coordinator-General (Appendix 1, Section 3, Condition 1 of the Coordinator-General's Assessment Report) identifies that the Mellaluka Springs Complex provides high value habitat for the black throated finch, the approval holder must:
  - revise black throated finch offset requirement in the BOS in accordance with the EPBC Act Offsets Policy and submit the revised BOS to the Minister for approval
  - (ii) management of any additional **black throated finch** offsets in accordance with Conditions 13 and 14 must commence prior to hydrological **impacts** on

the **Mellaluka Springs Complex**, with sites being **legally secured** within two years of that time.

Requirements for offsets for potential **subsidence**, groundwater and water resource **impacts** 

- m) details of how staged **subsidence**, groundwater and water resource **impacts** in the **Project Area** will be addressed in the BOS, including:
  - (i) description and map of the proposed stages of underground mining. The approval holder must advise the Minister of any changes to these staging details. Underground mining Stage 1 must be consistent with the corresponding definition in these conditions
  - (ii) description of how actual **subsidence**, groundwater and water resource **impacts** for all completed stages (as defined through Condition 11m)(i)) will be assessed at each stage
  - (iii) description of the extent, magnitude and timing of actual **subsidence impacts** observed in completed stages (as defined through Condition 11m)(i))
  - (iv) description of how actual **subsidence** and groundwater **impacts** from completed stages (as defined through Condition 11m)(i)) will be used to revise and update predicted **impact** areas for future stages
  - (v) table of predicted impact areas for each EPBC Act listed threatened species and community in Table 1 within the underground mining area (consistent with Condition 6c)) that allows comparison of actual impact areas with initial impact area predictions and updated impact area predictions. If additional impacted areas are identified as a result of the predictions, additional offsets must be implemented in line with Condition 11j)
  - (vi) written commitments from the approval holder that the balance of offset requirement at each stage (as defined through Condition 11m)(i)) will be implemented prior to commencement of that stage.
- n) rationale for the balance of offset required for underground mining impacts to be updated at each underground mining stage (as defined through Condition 11m)(i)) that includes detailed comparison of the ecological status of EPBC Act listed threatened species and communities within the subsidence impact area between baseline conditions and the end of the most recent underground mining stage
- o) details of how groundwater and water resource **impacts** on the **Matters of National Environmental Significance** will be addressed in the BOS including identification of additional potential offsets (see Condition 6f)) for the **Carmichael River** and **Doongmabulla Springs Complex**, to be developed in consultation with **the Department** and relevant Queensland Government agencies
- p) detail of how the BOS will be revised and provided to **the Minister** for approval prior to **commencement** of each underground mining stage (as defined through Condition 11m)(i)) including timeframes for revision that allow three months for review and approval of the plan.

12. **Mining operations** must not **commence** until the BOS is approved by **the Minister** in writing. The approved BOS must be implemented.

**Note:** A Biodiversity Offset Strategy is also required under the State Government approval for the project. A combined document should be prepared to address both State Government and EPBC Act approval conditions where possible.

### Offset area management plans

- 13. Within three months of identifying any offset area in accordance with Conditions 6, 8, 11 or 20, the **approval holder** must submit to **the Minister** for approval a management plan for that offset area. Each offset area management plan must address the relevant requirements of the BOS, and contain:
  - detailed baseline description of offset areas, including surveys undertaken, condition
    of existing Matters of National Environmental Significance and their habitats,
    relevant environmental values, area of primary habitat for each EPBC Act listed
    threatened species and community, connectivity with other habitat areas and
    biodiversity corridors
  - b) management measures and offset plans for each offset area to improve the habitats of **Matters of National Environmental Significance**
  - a table of specific goals and associated timeframes for habitat management measures for each offset area with criteria for assessing the success of habitat management measures and corrective measures to be implemented if criteria are not met
- 14. Once approved, offset area management plans must be implemented.

#### Biodiversity Funding

- 15. The **approval holder** must establish and/or contribute to a pool of funds established for the better protection and long term conservation of **EPBC Act listed threatened species** and communities listed in Table 1.
- 16. The mechanism to establish and/or contribute to a pool of funds, including terms of reference to support a regional approach, funding mechanisms and an initial work plan, must be provided to **the Minister** for approval three months prior to **commencement** of **mining operations**. The mechanism may be in the form of a trust fund, or other mechanism/s as agreed by **the Minister** in writing.
- 17. The approval holder must contribute \$100 000 (GST exclusive) per annum for 10 consecutive years to the pool of funds beginning from commencement of mining activities. The approval holder must provide notice of the establishment of and/or contribution to the pool of funds to the Department in writing prior to commencement of mining activities. Documentary evidence must be provided to the Department showing that the annual financial contributions to the pool of funds have been provided within 30 calendar days of each payment.

- 18. These funds must facilitate the development and implementation of research programs consistent with priorities to manage development impacts on EPBC Act listed threatened species and communities listed in Table 1 which are consistent with, and take into consideration, any relevant recovery plans, threat abatement plans and/or conservation advices. Research programs should identify measures to mitigate and manage the impacts on EPBC Act listed threatened species and communities listed in Table 1 and should address:
  - a) methodologies for a baseline survey that will report on each species' life history, movement patterns, habitat requirements and population dynamics. Survey methodologies must be in accordance with the Department's survey guidelines or alternative best practice methodologies that are agreed to in writing by the Minister prior to commencement and endorsed by a suitably qualified independent expert. The baseline survey must begin with the first year of the date of this approval
  - b) an ongoing monitoring program (developed from the baseline monitoring) for each species, to continue for the duration of the project approval, with annual reporting to **the Department**
  - c) commitments, including financial commitments and associated timeframes, that will be implemented by the **approval holder** to support the undertaking of research
  - d) the time frames for undertaking each research component
  - e) timing and methods of reporting research outcomes to **the Minister**, the scientific community and the public
  - f) outcomes of consultation with the Department on how the proposed Research Programs align with other studies for EPBC Act listed threatened species and communities listed in Table 1
  - g) identification of priority actions for funding must be decided in consultation with the Queensland Department of Environment and Heritage Protection and members of relevant Recovery Teams.
- 19. A review of funding must be undertaken five years after the establishment of the pool of funds and/or the **commencement** of the action or as otherwise agreed by **the Minister** in writing. This review must take into account progress of the research programs and any subsequent on ground actions, as well as the involvement of other holders of approvals under **the EPBC Act** in funding and administrative arrangements. The review must be provided to **the Department** within six months after the five year period.

### 3D Seismic Survey Management Plan

- 20. The approval holder must submit a 3D Seismic Survey Management Plan to the Minister for approval, allowing at least one month for approval. The Seismic Survey Management Plan must include the following information in relation to the 2014 program of seismic survey activities:
  - a) a description of seismic survey activities
  - b) a description of **impacts** of **seismic survey activities** on **Matters of National Environmental Significance**

- c) mitigation measures for seismic survey activities
- d) identification of offsets for residual impacts on at least 115 ha of black throated finch habitat, to be legally secured within two years of commencement of seismic survey activities.

**Note:** Offset areas identified are not intended to duplicate offset areas identified in accordance with Condition 11l).

21. **Seismic survey activities** must not **commence** until the 3D Seismic Survey Management Plan has been approved by **the Minister** in writing. The approved 3D Seismic Survey Management Plan must be implemented.

#### **Groundwater Flow Model Review**

- 22. The approval holder must undertake a peer review of the adequacy of the current groundwater flow model to characterise groundwater impacts. This review must consider the parameters used into the groundwater flow model, the required additional modelling information and the model re-runs outlined in Condition 23. The peer review must be undertaken by a suitably qualified independent expert, approved by the Minister in writing. The peer review report must be submitted to the Minister within four months of this approval and should identify any additional information requirements
- 23. The **approval holder** must re-run the groundwater flow model. These model revisions and re-runs must incorporate the following parameters in the scenarios and address the following additional information requirements:
  - a) re-define the current General Head Boundary (GHB) arrangement, as agreed by **the Department** in writing, including the following:
    - remove the GHB from its current location in all layers to the western edge of the model domain
    - (ii) review and justify the GHB conductance values used in the model to reflect the differences between aquifers and aquitards and also between aquifers (e.g. Clematis and Colinlea Sandstones), and modify if required
    - (iii) GHB cell elevations to be re-set using data as agreed by **the Department** in writing
    - (iv) report on the impacts on groundwater levels and net flows between the model domain for the revised GHB boundaries and compare with previous modelling results.
  - b) review and justify the recharge parameters for the Clematis Sandstone to represent the flux into the recharge beds of the GAB, and modify if required
  - document outflow mechanisms used in the model for the **Doongmabulla Springs** Complex and individual model layers, using maps to show the spatial distribution of model discharges
  - d) document and incorporate known licensed groundwater extractions within the model
  - e) document and justify any other changes made as part of the model re-runs that are not outlined above

- f) as per the IESC information guidelines provide an assessment of the quality of, and risks and uncertainty inherent in, the data used in the background data and modelling, particularly with respect to predicted potential scenarios
- g) provide adequate data (spatially and geographically representative) to justify the conceptualisation of topographically driven flow from south to north (and west to east) in both shallow and deeper aquifers.
- 24. The outcomes of the model re-runs are to be reviewed in order to inform the review of the GMMP and the Rewan Formation Connectivity Research Plan, and to correct any subsequent inaccuracies in the **Matters of National Environmental Significance** management plan/s, prior to submitting to **the Minister** for approval.

## Research and management requirements

GAB springs research plan

- 25. At least three months prior to commencing excavation of the first box cut, the approval holder must submit for the approval of the Minister a GAB Springs Research Plan that investigates, identifies and evaluates methods to prevent, mitigate and remediate ecological impacts on the EPBC listed community of native species dependent on natural discharge of groundwater from the Great Artesian Basin, including the Doongmabulla Springs Complex, in the Galilee Basin. The GAB Springs Research Plan must include but is not limited to the following:
  - research aims and rationale with reference to existing scientific research on GAB spring hydrogeology and ecology
  - b) identify priority actions for potential offsets to protect and manage the GAB springs
  - c) personnel responsible for conducting research and their qualifications
  - d) timeframes for research and reporting
  - e) methods, including but not limited to, conceptualisation of the hydrogeology of the springs, ecological surveys to determine the composition of the GAB spring community, an assessment of transferability of approaches to prevent and mitigate hydrological **impacts** on springs in the Surat Basin, determination of water requirements (including ecological response thresholds) of the GAB spring community, and development and evaluation of methods to prevent, remediate and mitigate ecological **impacts**
  - f) an analysis of potential mitigation activities, such as but not limited to, re-injection to the groundwater source aquifer to maintain pressure head, flows and ecological habitat at the **Doongmabulla Springs Complex**
  - g) an explanation of how research outcomes will directly inform the monitoring, management, prevention, mitigation and remediation of **impacts** on the **Doongmabulla Springs Complex**
  - h) a peer review of the draft GAB Springs Research Plan, by a **suitably qualified independent expert**, approved by **the Minister** in writing, and a table of changes made in response to the peer review

- i) The GAB Springs Research Plan must be published on the proponent's website for the life of the project, submitted to **the Minister** within ten business days of completion, and be made available for the **Bioregional Assessment of the Galilee Basin sub-region and the Lake Eyre Basin and any subsequent iterations**
- 26. The approval holder must not commence excavation of the first box cut until the GAB Springs Research Plan has been approved by the Minister in writing. The approved GAB Springs Research Plan must be implemented.

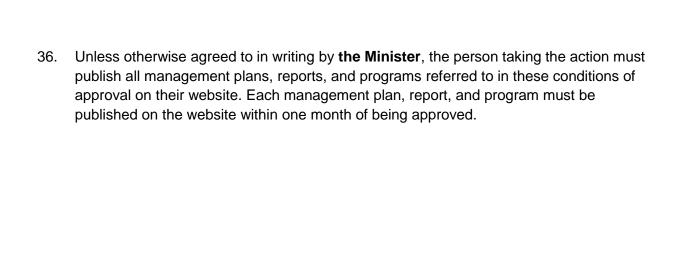
### Rewan Formation Connectivity Research Plan

- 27. At least three months prior to commencing excavation of the first box cut, the approval holder must submit for the approval of the Minister a Rewan Formation Connectivity Research Plan ('Rewan Research Plan') that characterises the Rewan Formation within the area impacted by the mine. The Research Plan must include but not be limited to the following:
  - a) research aims
  - b) personnel responsible for conducting research and their qualifications
  - c) timeframes for research and reporting
  - d) methods, including, but not limited to, seismic surveys to determine the type, extent and location of fracturing, faulting and preferential pathways (including any fracturing induced by longwall mining **subsidence**) and an examination of the hydraulic properties (including but not limited to petrophysical analysis and facies mapping) of the Rewan Formation, to better characterise the Rewan Formation and the contribution of fracturing, faulting and preferential pathways to connectivity, including a description of how research will be undertaken in a manner that does not cause **impacts** on **Matters of National Environmental Significance** (unless the activities will be undertaken in accordance with a plan approved pursuant to conditions of this approval)
  - e) an explanation of how research will inform the GMMP, any regional groundwater and surface water monitoring and assessment program, or **Bioregional**Assessment for the Galilee Basin sub-region and the Lake Eyre Basin and any subsequent iterations
  - f) a peer review of the Rewan Research Plan, by a suitably qualified independent expert, approved by the Minister in writing, and a table of changes made in response to the peer review
- 28. The approval holder must not commence excavation of the first box cut until the Rewan Research Plan has been approved by the Minister in writing. The approved Rewan Formation Connectivity Research Plan must be implemented.

#### Standard conditions

29. Within 30 days of the **commencement** of the action, the person taking the action must advise **the Department** in writing of the actual date of **commencement**.

- 30. The person taking the action must maintain accurate records substantiating all activities associated with or relevant to the conditions of approval, including measures taken to implement the management plans, reports, and programs required by this approval, and make them available upon request to the Department. Such records may be subject to audit by the Department or an independent auditor in accordance with section 458 of the EPBC Act, or used to verify compliance with the conditions of approval. Summaries of audits will be posted on the Department's website. The results of audits may also be publicised through the general media.
- 31. Within three months of every 12 month anniversary of the commencement of the action, the person taking the action must publish a report on their website addressing compliance with each of the conditions of this approval, including implementation of any management plans as specified in the conditions. Documentary evidence providing proof of the date of publication and non-compliance with any of the conditions of this approval must be provided to the Department at the same time as the compliance report is published.
- 32. Upon the direction of **the Minister**, the person taking the action must ensure that an independent audit of compliance with the conditions of approval is conducted and a report submitted to **the Minister**. The independent auditor must be approved by **the Minister** prior to the **commencement** of the audit. Audit criteria must be agreed to by **the Minister** and the audit report must address the criteria to the satisfaction of **the Minister**.
- 33. If the person taking the action wishes to carry out any activity otherwise than in accordance with the management plans, reports, and programs as specified in the conditions, the person taking the action must submit to **the Department** for **the Minister**'s written approval a revised version of that management plans, reports, and programs. The varied activity shall not **commence** until **the Minister** has approved the varied management plans, reports, and programs in writing. **The Minister** will not approve a varied management plans, reports, and programs unless the revised management plans, reports, and programs would result in an equivalent or improved environmental outcome over time. If **the Minister** approves the revised management plans, reports, and programs, that management plans, reports, and programs must be implemented in place of the management plans, reports, and programs originally approved.
- 34. If the Minister believes that it is necessary or convenient for the better protection of World Heritage properties, National Heritage places, Wetlands of international importance, listed threatened species and communities, listed migratory species, the Great Barrier Reef Marine Park or a water resource, in relation to coal seam gas development and large coal mining development to do so, the Minister may request that the person taking the action make specified revisions to the management plans, reports, and programs specified in the conditions and submit the revised management plans, reports, and programs for the Minister's written approval. The person taking the action must comply with any such request. The revised approved management plans, reports, and programs must be implemented. Unless the Minister has approved the revised management plans, reports, and programs, then the person taking the action must continue to implement the management plans, reports, and programs originally approved, as specified in the conditions.
- 35. If, at any time after 10 years from the date of this approval, the person taking the action has not **substantially commenced** the action, then the person taking the action must not substantially **commence** the action without the written agreement of **the Minister**.



#### **Definitions**

Approval holder: The person to whom the approval is granted.

<u>Bioregional Assessment for the Galilee Basin sub-region and the Lake Eyre Basin and any subsequent iterations</u>: will be conducted in conjunction with relevant state and territory government agencies and natural resource management bodies and entails a scientific analysis of the ecology, hydrology and geology for the purpose of assessing the potential risks to water resources in the area as a result of the direct and indirect **impacts** of coal seam gas development and large coal mining development.

<u>Black throated finch</u>: means the black throated finch (southern) (*Poephila cincta* subsp. *cincta*) listed as a threatened species under **the EPBC Act** 

<u>Brigalow ecological community</u>: means Brigalow (*Acacia harpophylla* dominant and codominant), listed as a threatened ecological community under **the EPBC Act**.

<u>Carmichael River</u>: the Carmichael River and its riparian zone between the Doongmabulla Springs and the Belyando River.

<u>Commencement / commence / commenced / commencing</u>: is the first instance of any specified activity. Unless the activity is specifically defined for the purposes of these conditions, commencement of an activity includes any physical disturbance including clearing of vegetation, earthworks, new road works, new rail works, construction of new camps, development of mining associated infrastructure and **mining operations**. Commencement does not include:

- a) erection of signage or fencing
- minor physical disturbance necessary to undertake pre-clearance surveys or establish monitoring programs or associated with the mobilisation of the plant, equipment, materials, machinery and personnel prior to the start of railway and road development or construction; or
- c) activities that are critical to commencement that are associated with mobilisation of plant and equipment, materials, machinery and personnel prior to the start of railway or road development or construction only if such activities will have no adverse impact on MNES, and only if the approval holder has notified the Department in writing before an activity is undertaken.

Community of native species dependent on natural discharge of groundwater from the Great Artesian Basin: means the community of native species dependent on natural discharge of groundwater from the Great Artesian Basin, listed as a threatened ecological community under the EPBC Act.

<u>Coordinator-General's Assessment Report</u>: The Queensland Coordinator-General (2014) Carmichael Coal Mine and Rail Project: Coordinator-General's evaluation report on the environmental impact statement May 2014. Department of State Development, Infrastructure and Planning, Brisbane, Queensland

<u>The Department:</u> is the Australian Government Department administering the *Environment Protection and Biodiversity Conservation Act 1999.* 

<u>Doongmabulla Springs Complex</u>: the groundwater-fed springs located approximately 8 kilometres from the western edge of the mining lease boundary and consisting of Moses Spring, Little Moses Spring and Joshua Spring (refer pp. 106-108 of the Coordinator-General's Assessment Report).

<u>Environmental values</u>: includes but is not limited to habitat for **EPBC Act listed threatened species and communities** and hydrology of identified water resources.

EPBC/ EPBC Act: means the Environment Protection and Biodiversity Conservation Act 1999 (Cth)

<u>EPBC Act Offsets Policy</u>: means the *Environment Protection and Biodiversity Conservation Act* 1999 Environmental Offsets Policy (October 2012).

<u>EPBC Act listed threatened species and/or community/ies</u>: means a threatened species or community, or a migratory species listed under **the EPBC Act**.

<u>Excavation of the first box cut</u>: means bulk earthworks excavating the first box cut required for either underground or open cut mining, which for the avoidance of doubt does not include clearing or topsoil stripping.

<u>Galilee Basin Strategic Offset Strategy</u>: is the Queensland Government Department's Galilee Basin Strategic Offset Strategy (2013) or any future updated version.

<u>Groundwater conceptual model</u>: is the conceptual groundwater model developed for the project as described in the Adani Mining Pty Ltd (2013) *Carmichael Coal Mine and Rail Project Supplementary Environmental Impact Statement* at Appendix K6.

Impact/s/ed: as defined in section 527E of the EPBC Act.

<u>IESC Information Guidelines</u>: are *Information Guidelines for Independent Expert Scientific*Committee advice on coal seam gas and large coal mining development proposals, April 2014.

<u>Legally secure</u>: means to secure a covenant or similar legal agreement in relation to a site, to provide enduring protection for the site against developments incompatible with conservation.

<u>Matters of National Environmental Significance</u>: in the context of this approval includes the following:

#### Listed Threatened Species and Communities

Black throated finch (southern) (Poephila cincta subsp. cincta)

**Brigalow ecological community** 

Ornamental snake (Denisonia maculata)

Squatter pigeon (southern) (Geophaps scripta subsp. scripta)

Waxy cabbage palm (Livistona lanuginosa)

Yakka skink (Egernia rugosa)

Community of native species dependent on discharge from the Great Artesian Basin (**Doongmabulla Springs Complex**)

Water Resources

**Carmichael River** (Carmichael River and its riparian zone between the Doongmabulla Springs and the Belyando River)

### Mellaluka Springs Complex

Community of native species dependent on discharge from the Great Artesian Basin (**Doongmabulla Springs Complex**)

Waxy cabbage palm (Livistona lanuginosa)

<u>Mellaluka Springs Complex</u>: the groundwater-fed springs located to the south-eastern section of the mine area and consisting of Mellaluka Spring, Stories Spring and Lignum Spring (refer pp. 168-169 of the <u>Coordinator-General's</u> Assessment Report).

<u>Mining operations</u>: are the extraction of ore from the ground as well as any immediately associated activities, including initial clearing of vegetation, removal and storage of overburden, storage of ore and dewatering, but not including exploratory surveys or the construction or operation of transport, accommodation or power generation infrastructure.

<u>The Minister</u>: is the Minister responsible for administering the *Environment Protection and Biodiversity Conservation Act 1999* and includes a delegate of the Minister.

<u>Numerical groundwater model</u>: means any computational method that represents an approximation of an underground water system that simulates hydraulic heads (and watertable elevations in the case of unconfined aquifers) and groundwater flow rates within and across the boundaries of the system under consideration.

<u>Ornamental Snake</u>: means the ornamental snake (*Denisonia maculata*), listed as a threatened species under **the EPBC Act**.

<u>Project Area</u>: all disturbance areas as defined in the maps at Appendix A. It is noted that minor alterations may be made in order to avoid **Matters of National Environmental Significance** or State Significant Biodiversity Values found during pre-clearance surveys. These are permitted only where they will result in a lower level of impact to these matters.

<u>Rail (west)</u>: is a 120 km dual gauge greenfield rail line connecting the mine as far east as Diamond Creek, to provide for the export of coal via the Port of Hay Point (Dudgeon Point expansion) and the Port of Abbot Point.

Rail (east): is a 69 km narrow gauge portion of greenfield rail line running east from Diamond Creek to the existing Goonyella and Newlands rail systems, to provide for the export of coal via the Port of Hay Point (Dudgeon Point expansion) and the Port of Abbot Point.

<u>Seismic survey activities</u>: includes any activity involving ground disturbance associated with 3D seismic survey over an area of 2304 ha within mining lease EPC 1690.

<u>Specified component</u>: is any part of the approved action that **the Minister** has agreed in writing to consider individually for the purposes of these conditions, and also includes the six components specified in Table 1.

<u>Squatter Pigeon</u>: means the squatter pigeon (Southern) (*Geophaps scripta* subsp. *scripta*), listed as a threatened species under **the EPBC Act**.

<u>State approvals</u>: include any permits, licences or other authorisations, including any associated conditions, issued in relation to the action by any Queensland Government agency.

<u>Subsidence</u>: means the totality of subsidence effects and subsidence **impacts**; where 'subsidence effects': means deformation of the ground mass due to mining, including all mining-induced ground movements, such as vertical and horizontal displacement, tilt, strain and curvature; and 'subsidence **impacts**': means physical changes to the ground and its surface caused by subsidence effects, including tensile and shear cracking of the rock mass, localised buckling of strata caused by valley closure and upsidence and surface depressions or troughs.

<u>Suitably qualified independent expert</u>: means a person who has professional qualifications, training, skills or experiences related to the nominated subject matter and can give authoritative

assessment, advice and analysis on performance relative to the subject matter using the relative protocols, standards, methods or literature

Survey Guidelines: include the following:

Matters of National Environmental Significance, Significant Impact Guidelines 1.1, *Environment Protection and Biodiversity Conservation Act 1999:* 

http://www.environment.gov.au/epbc/publications/nes-guidelines.html

Survey Guidelines for Australia's Threatened Frogs, Threatened Mammals, Threatened Reptiles and Threatened Bats: http://www.environment.gov.au/epbc/guidelines-policies.html

Survey Guidelines for Australia's Threatened Birds:

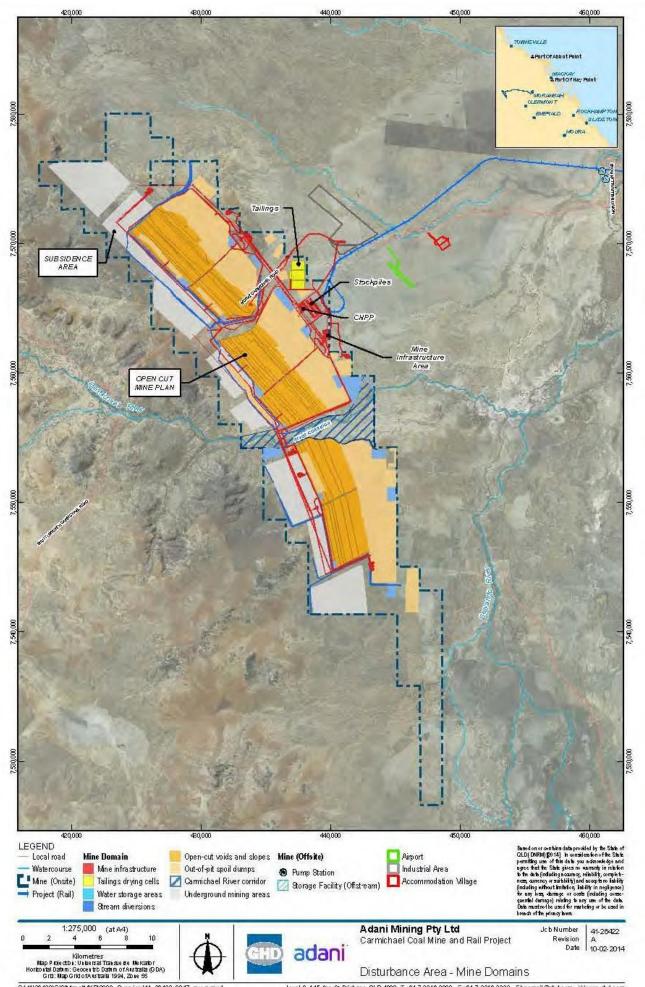
http://www.environment.gov.au/resource/survey-guidelines-australias-threatened-birds-guidelines-detecting-birds-listed-threatened

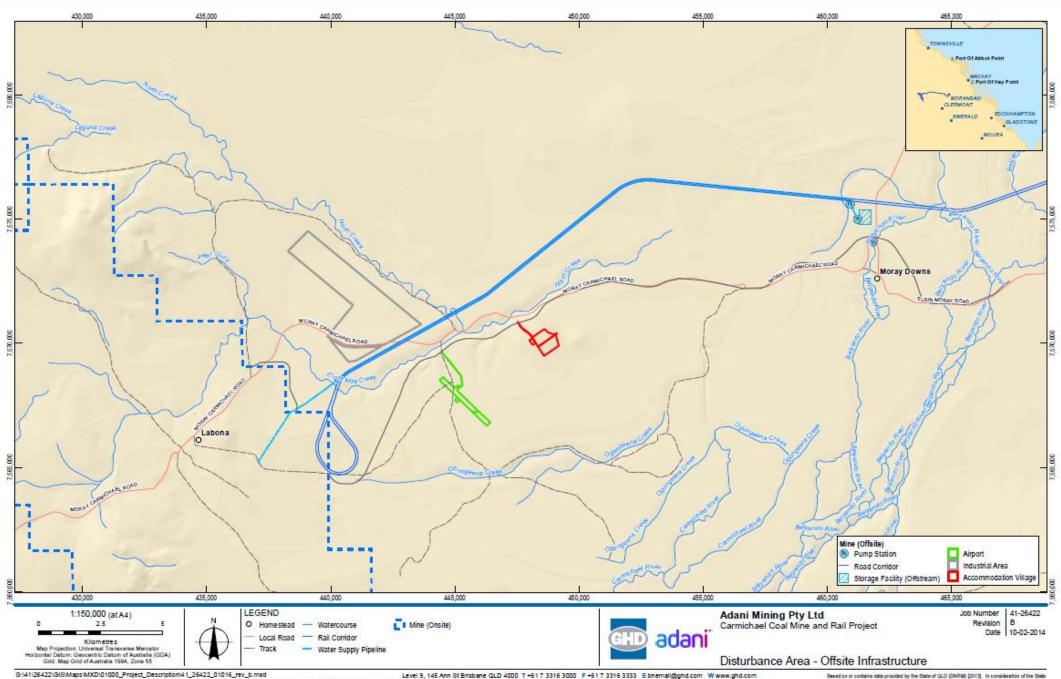
<u>Underground mining Stage 1</u>: means years 1-10 of underground mining including all associated activities including box cut excavation, portal construction, long wall construction and longwall panel mining. Multi seam mining within the first underground mine will occur during this time period. This definition and timing provides certainty and confidence in regards to the assessment of actual **subsidence** related **impacts** versus predicted **subsidence** related **impacts** that is required to be undertaken at the conclusion of underground mining Stage 1.

<u>Water take</u>: is extraction of water from a regulated water resource, in accordance with an authorisation by the regulating body.

<u>Waxy Cabbage Palm</u>: means the waxy cabbage palm (*Livistona lanuginosa*) listed as a threatened species under **the EPBC Act**.

Yakka Skink: means the yakka skink (*Egernia rugosa*), listed as a threatened species under **the EPBC Act**.





G:l41\26422\GIS\Maps\MXD\01000\_Project\_Description|41\_26422\_01016\_rev\_b.mxd

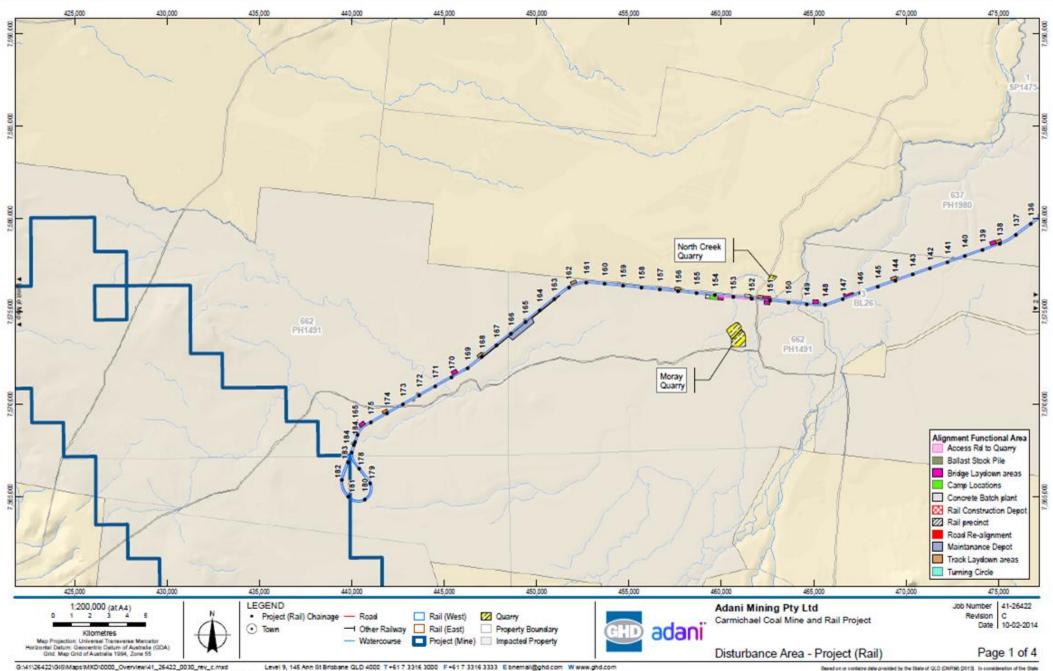
© 2013 While GHD Pty Ltd has taken care to ensure the accuracy of this product, GHD Pty Ltd GA, DME, Adars and DNRM make no representations or warranties about its accuracy, completeness or suitability for any picticular purpose.

GHD Pty Ltd, GA, DME, Adars and DNRM cannot accept liability of any bind (whether in comtract, tort or otherwise) for any expenses, losses, damages and/or costs (including indirect or consequential damage) which are or may be incurred as a result of

the product being inaccurate, incomplete or unsuitable in any way and for any reason.

Data source: DME: EPC1600 (2010/EPC1080 (2011); DNRM: Bioregion Boundary (2011); © Commonwealth of Australia (Geoscience Australia); Watercourse, Tracks (2007); Adant. Alignment Opt 11 Rev 2 (SP1 and 2)(2013), Offsite Infrastructure (2013). Created by: AJ

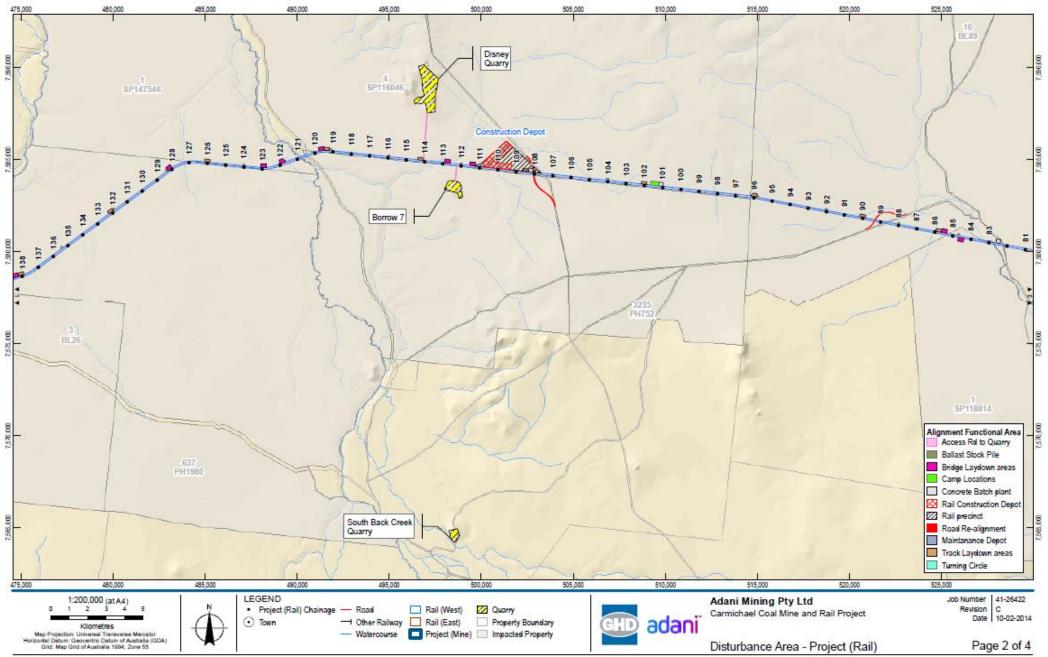
seaso or consens sam provises by the class of ULD (phrint) port of, it consented or the class permitting use of this date you acknowledge and ages that the State gless no warranty in relation to the data (including ecorrary, reliability, completeness, currency or suitability) and ecosph no liability (including without limitation, liability in regispense) for my loss, derage or costs (including conse-quents) deraugh initiating to any use of the data. Date south not be used for nativating or be used in breach of the privacy laws.



G:41/26422/GIS/Maps/MXD/0000\_Overview/41\_26422\_0030\_rev\_c.mxd Level 9, 145 Ann St Brisbane QLD 4000 T +61 7 3316 3030 F +61 7 3316 3333 Ebnemali@ghd.com. W www.phd.com
6 2013, While QHD Py Ltd has taken care to ensure the excuracy of this product, QHD Py Ltd, QA, DME, DNRM and Adard names not social tability for any particular purpose.
GND Py Ltd, QA, DME, DNRM and Adard names accord tability has ever not be considered and any elementation of the considered and purpose.
GND Py Ltd, QA, DME, DNRM and Adard names accord tability has ever not be incomed as a result of

the product being inaccurate, incomplete or unsultable in any way and for any reason.
Data source DNRM DDS (2016) DDS (2013), © Commonwealth of Australia (Geoscience Australia): Localities, Railways, Roads, Watercourse (2007); Adam: Project changes, Functional Areas, Alignment SP1 Opt11 Rev2, SP2 Opt 9 Rev 3 (2013);
DME: EPC1900 (2010) / EPC1900 (2011); Commonwealth of Australia (Geoscience Australia): Localities, Railways, Roads, Watercourse (2007); Adam: Project changes, Functional Areas, Alignment SP1 Opt11 Rev2, SP2 Opt 9 Rev 3 (2013);
DME: EPC1900 (2010) / EPC1900 (2011); Commonwealth of Australia (Geoscience Australia): Localities, Railways, Roads, Watercourse (2007); Adam: Project changes, Functional Areas, Alignment SP1 Opt11 Rev2, SP2 Opt 9 Rev 3 (2013);
DME: EPC1900 (2011) / EPC1900 (2011); Commonwealth of Australia (Geoscience Australia): Localities, Railways, Roads, Watercourse (2007); Adam: Project changes, Functional Areas, Alignment SP1 Opt11 Rev2, SP2 Opt 9 Rev 3 (2013);
DME: EPC1900 (2011) / EPC1900 (2011); Commonwealth of Australia (Geoscience Australia): Localities, Railways, Roads, Watercourse (2007); Adam: Project changes, Functional Areas, Alignment SP1 Opt11 Rev2, SP2 Opt 9 Rev 3 (2013);
DME: EPC1900 (2011) / EPC1900 (2011); Commonwealth of Australia (Geoscience Australia): Localities, Railways, Roads, Watercourse (2007); Adam: Project changes, Functional Areas, Alignment SP1 Opt11 Rev2, SP2 Opt 9 Rev 3 (2013);
DME: EPC1900 (2011) / EPC1900 (2011); Commonwealth of Australia (Commonwealth of Australia): Localities, Railways, Roads, Watercourse (2007); Adam: Project changes, Functional Areas, Alignment SP1 Opt11 Rev2, SP2 Opt 9 Rev 3 (2013);
DME: EPC1900 (2011) / EPC1900 (2011); Commonwealth of Australia (2013);
DME: EPC1900 (2014) / EPC1900 (2014); EPC190 (2014);
DME: EPC1900 (2014) / EPC190 (2014);
DME: EPC

personal or constant and provision by the control CAD (privile) port of the personal port of



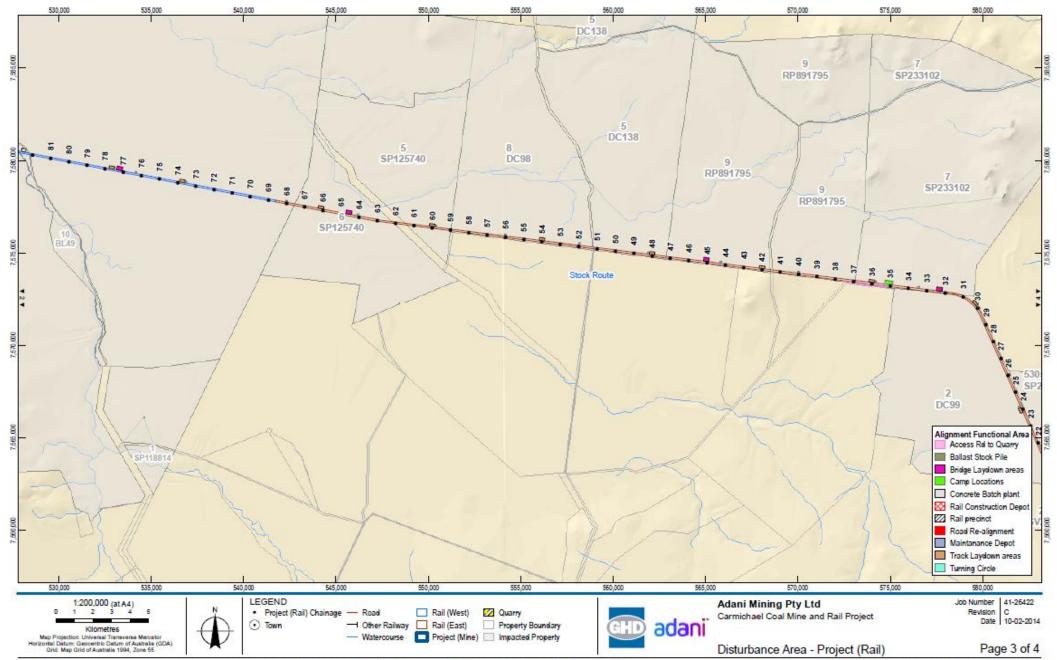
G:41\2642\GISIMaps\MXDI0000\_Overview\41\_26422\_0030\_rev\_c.mxd Level 9, 145 Ann St Brisbane QLD 4000 T +617 3316 3000 F +517 3316 3333 E bnemali@ghd.com Www.ghd.com

6 2013 Write GHD Py Ltd, his twice case to ensure the accuracy of this product, GHD Py Ltd, QA, DME, DNRM and Adam cannot accept faisibility for any bring feeded from the control of the product of the product product of the product being inaccurate, incomplete or unsuitable in any way and for any reason.

6 2015 MRM. DEM, DGSQB, DCDB (2015), © Commonweith of Australia (Geoscience Australia): Localities, Failways, Roads, Watercourse (2007); Adam! Project changes, Functional Areas, Algoriment SP1 Opt11 Rev2, SP2 Opt 9 Rev 3 (2015);

DME: EPC1690 (2010) / EPC1080 (2011). Created by: MS

Seared on or contains data provided by the State of QLD (DNRM) (2015). In consideration of the State permitting use of this data you acknowledge and agree that the State gives no searchy in relation to the data (noticing accuracy, relatibility, completeness, currency or authoritis) and acception relatibility (including without limitation, latelity in regigence) for early loss, damage or costs (including consequential itemage) relating to any use of the data. Data must not be used for marketing or be used in treach of the privacy less.



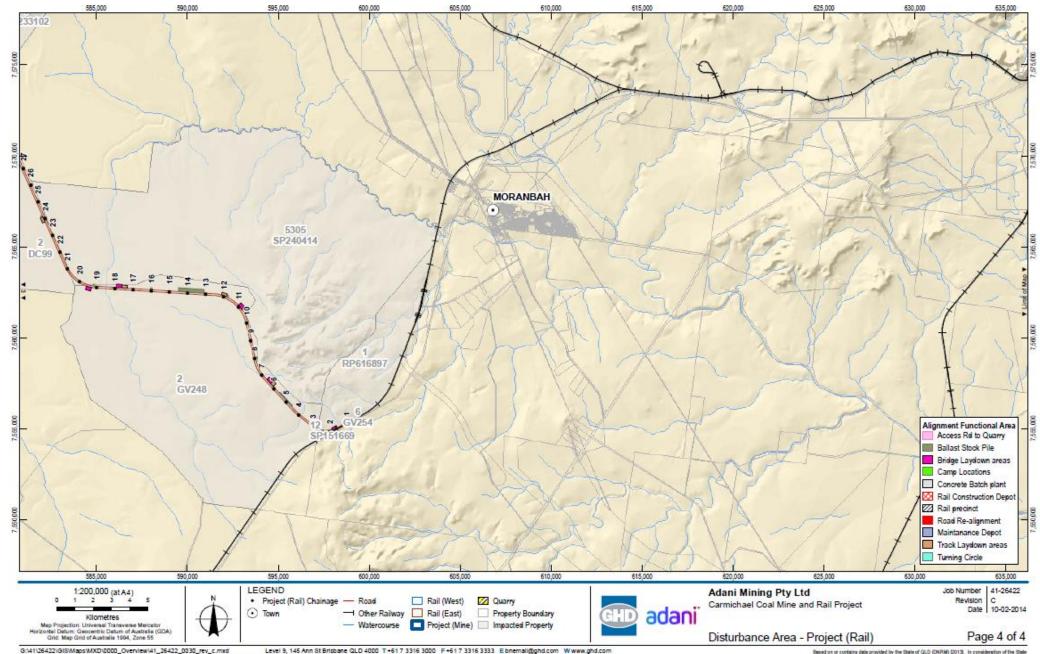
G:41\2642\GisiMaps\MXDi0000\_Overview\41\_26422\_0030\_rev\_c.mxd Level 9, 145 Ann St Brisbane QLD 4000 T +617 3316 3030 F +617 3316 3333 E bnemal@ghd.com Www.ghd.com

@ 2013, While GHD Py Ltd, his taken case to ensure the accuracy of this product, GHD Py Ltd, QA, DME, DNRM and Adard names an orapresentations or warranties about its accuracy, completeness or suitability for any bind principles. Quite of the product being inaccurate, incomplete or unsuitable in any way and for any reason.

Date source DNRM, DEM (2018), QCDB (2013), Q Commonweith of Austraties (Geoscience Australia): Localities, Railways, Roads, Watercourse (2007); Aden: Project changes, Functional Areas, Algument SP1 Opt11 Rev2, SP2 Opt 9 Rev 3 (2015);

DME: EPC1690 (2010) / EPC1080 (2011). Created by MS

Based on or contains data provided by the State of QLO (DNRM) (2013). In consideration of the State permitting use of this data you acknowledge and agree that the State gives no searcely in relation to the data (Induland accuracy, relatingly, completeness, coverage or substituting and exception relating (including without limitation, liability in regispecos) for any loss, damage or costs (including consequential identity) relating to any use of the data. Data must not be used for mentioring or be used in treach of the privacy laws.



© 2013. While GHD Ply Ltd hes taken care to ensure the accuracy of this product, GHD Ply Ltd, QA, DME, DNRM and Adam make no representations or warranties about its accuracy, completeness or suitability for any particular purpose.

GHD Ply Ltd, QA, DME, DNRM and Adam cannot accept liability of any kind (whether in contract, tort or otherwise) for any expenses, losses, damages and/or costs (including indirect or consequential damage) which are or may be incurred as a result of

seased on a context designorate dy the status of ULLD (EARTM) (2011). In considerance of the Sales permitting use of this data you acknowledge and agree that the Sales given on weartady in relation to the data (Indulate) accuracy, relatability, completeness, currency or subdelify) and except no featility (Ruchding without intention, featility in realigement) for emy loss, designage or costs directing conse-quential designage relating to any use of the data. Data must not be used for marketing or be used in intents of the privacy laws.